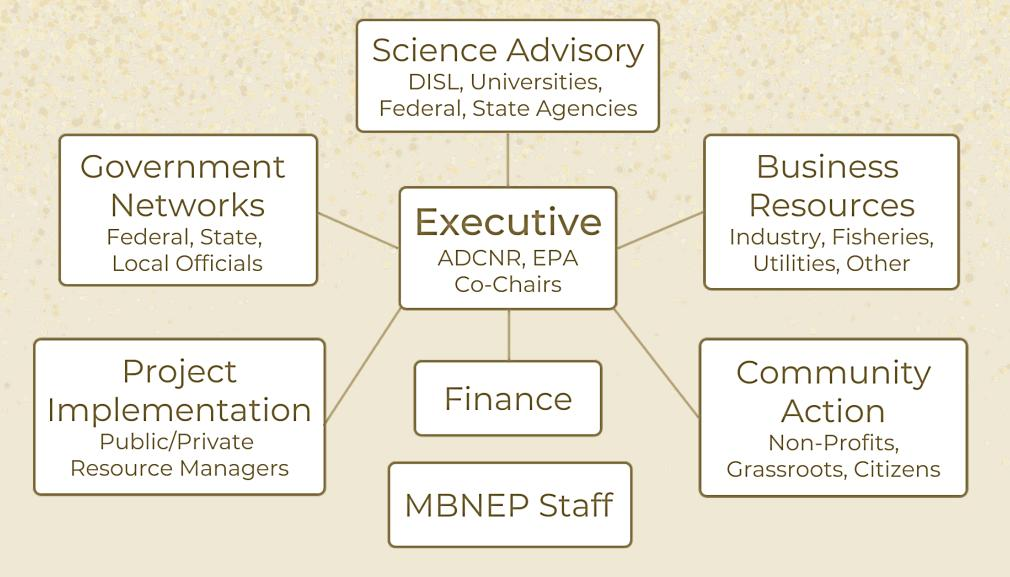
Mobile Bay National Estuary Program

Highlights of Management Conference Accomplishments 2022











Linear Feet 7080



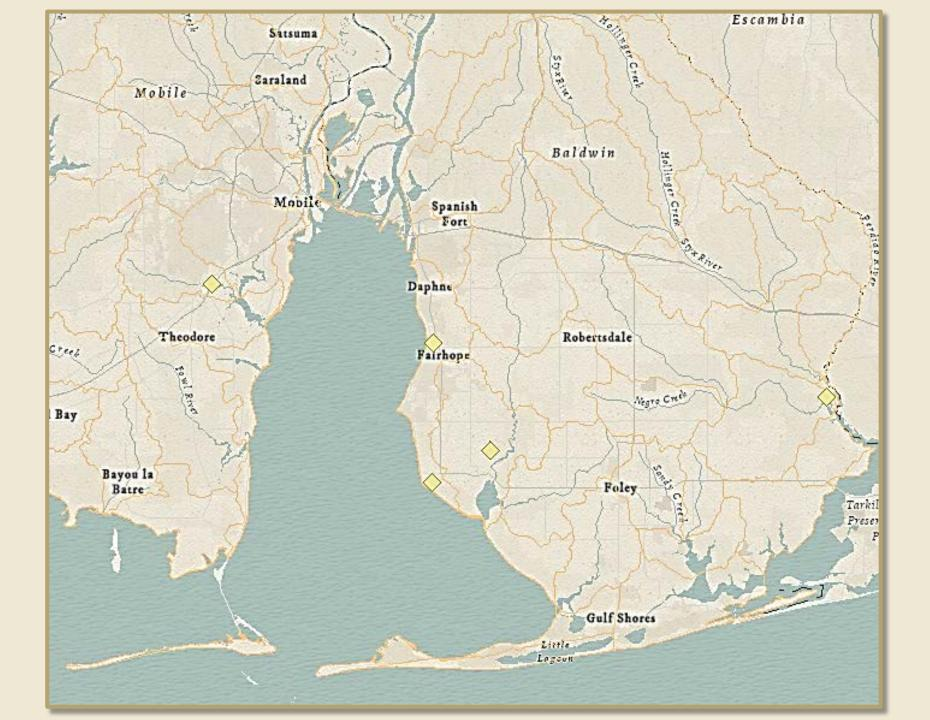
Acres

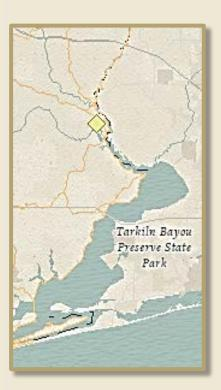
2380.25



<u>Dollars</u> \$169,145,419







Blackwater North Perdido Watershed





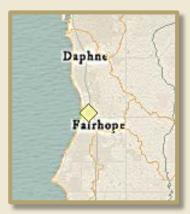
Waterhole Branch Weeks Bay Watershed





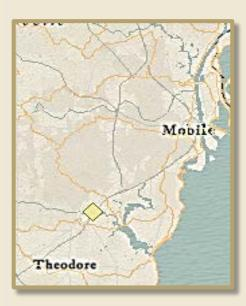
Maury Parcel Weeks Bay Watershed





Fairhope Triangle Eastern Shore Watershed






Lower Halls Mill
Creek
Dog River Watershed







Hurricane Debris Removal Wolf Bay Watershed





Headwaters Bon Secour Watershed






Headwaters
Wolf Bay Watershed



Daphne Fairhop: Tributary at Marlow

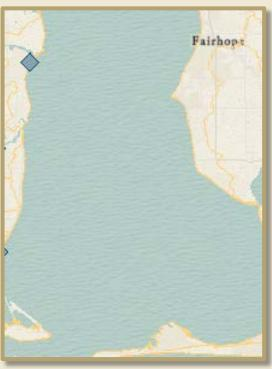
Weeks Bay Watershed





Canterbury D'Olive Watershed





Deer River Western Shore Watershed





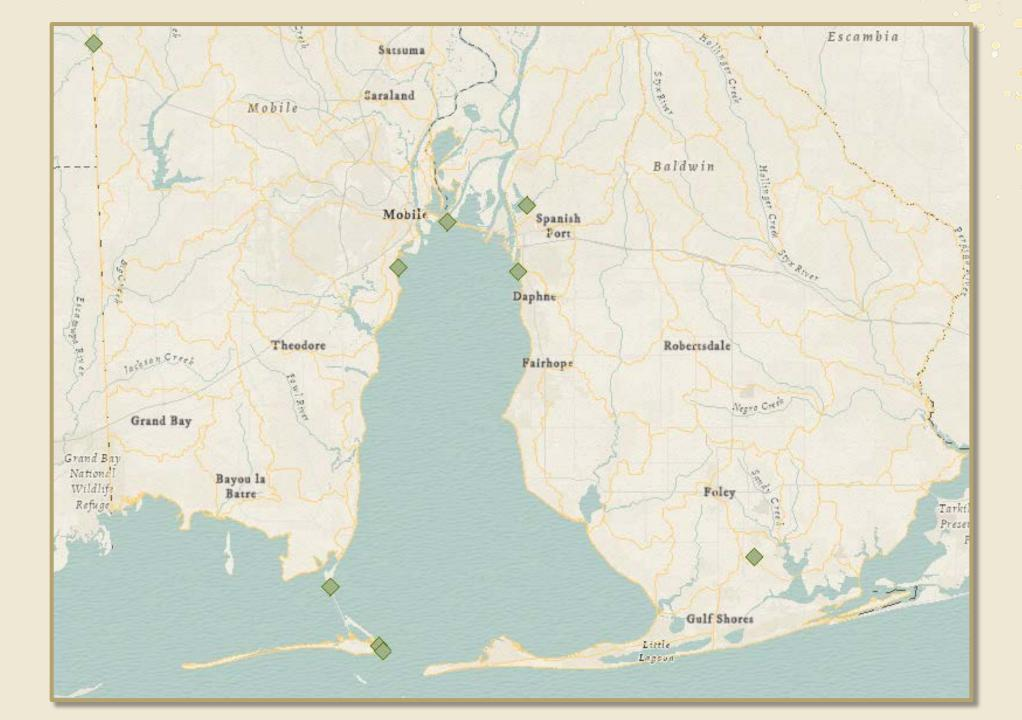
Fowl River Spits
Fowl River
Watershed





Dauphin Island Causeway Western Shore Watershed





Refuge

Dauphin Island's East End, Billy
Goat Hole and
Cedar Point





Mobile's Brookley by the Bay






Mobile County's
Escatawpa
Hollow





Spanish Fort's Causeway and Bay Minette Forest








Daphne's Bayfront Park



Foley Ta Pr

Foley's Graham Creek Nature Preserve



Celebrating the Accomplishments



AWARDS













2023

- A New CCMP
- A Comprehensive Shoreline
 Management Plan for the
 Western Shore
- Initiating our last watershed management plan

Looking toward the future





The MBNEP Management Conference



TO OUR SPONSORS

















Marine Education and Research